WELCOME!

WHY ARE WE HERE TODAY?

The City of Campbell River is developing a concept for Maryland Park and Palmer Meadows area (270 Maryland Road). The existing park is undeveloped and the neighbourhood is in need of park amenities.

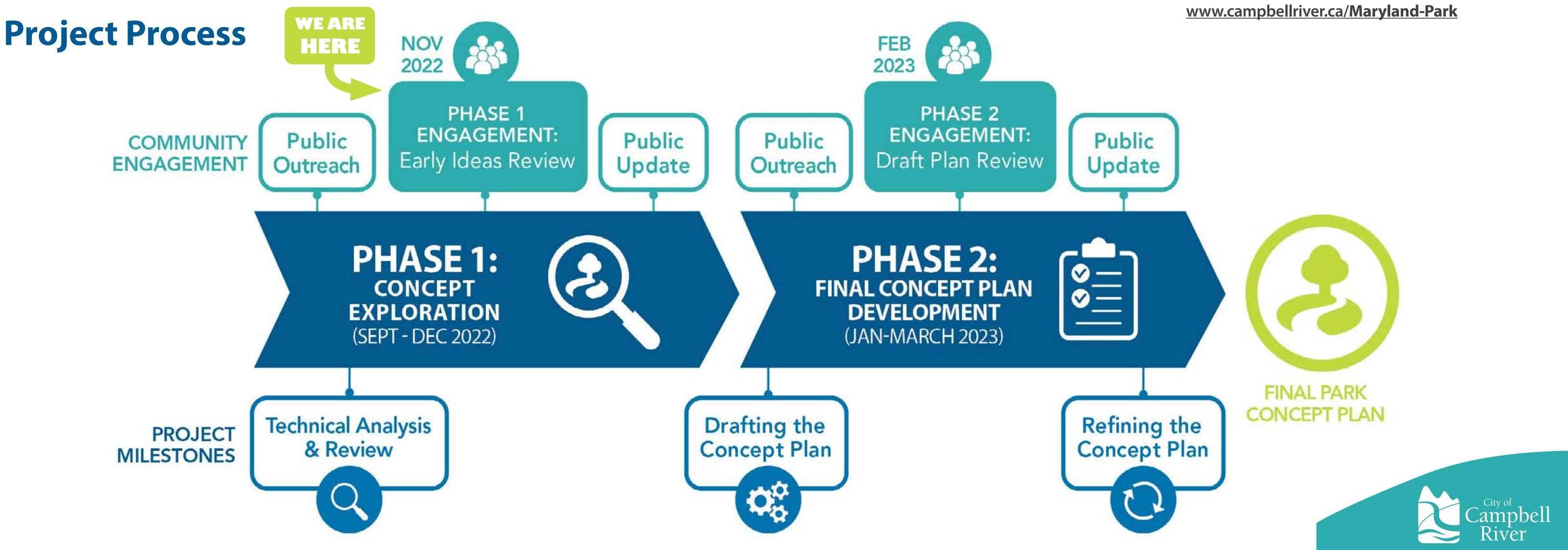
Please join us to share your input and help inform a park concept plan.

PARK CONTEXT

The park is located within the Maryland Estates residential neighbourhood which has grown over the last decade. Maryland Park is on the City's Greenways Loop and provides a connection to Willow Creek Conservation Area.

PLANNING FOR CHANGE

This dedicated parkland presents an opportunity to develop park amenities within walking distance for neighbourhood residents such as improved trails, a playground, and a picnic area.



MARYLAND PARK CONCEPT PLAN

WHAT IS A PARK **CONCEPT PLAN?**

A Park Concept Plan is a long-term, strategic document that a community uses to plan, prioritize, and budget for park improvements over time. The Park Concept Plan helps to guide future park upgrades, environmental considerations, and recreational use.

The Park Concept Plan process for Maryland Park was initiated in September 2022 and is planned to be complete by Spring 2023.

How to share your feedback...



TALK WITH US!

Project team members are here today to listen to your thoughts and discuss your ideas.

PHASE 1

EXPLORATION

CONCEPT



POST YOUR IDEAS

Add your feedback to a display board for others to see.



FILL OUT A FEEDBACK FORM

Submit your completed form in the submission box. Forms are also available at the City or online at:

EXISTING CONDITIONS

CONNECTION TO WILLOW CREEK **CONSERVATION AREA**





PARK ENTRY FROM WILLOW CREEK ROAD



VIRGINIA

20

50

NORTH

LEGEND – EXISTING CONDITIONS

PARK BOUNDARY

PARK ENTRY

PRIMARY TRAIL

PRIMARY DESIRE LINE

SECONDARY DESIRE LINE

DRAINAGE SWALE (SEASONAL WATER)

GREENWAYS LOOP

MARYLAND PARK CONCEPT PLAN



PARK ENTRY FROM **ROSE PLACE**

EAGLE TREE



(2)

PHASE 1

EXPLORATION

CONCEPT

PRIMARY DESIRE LINE



SECONDARY DESIRE LINE



DRAINAGE SWALE (SEASONAL WATER)



WEST END OF PARK



YOUNG TREES & CLEARED BLACKBERRY



PEDESTRIAN CROSSING



EARLY IDEAS MAP



6)(10)

CREEK RD

PARK ENTRY SIGNAGE **& AMENITIES**

(4) (5)

EXISTING FOOTBRIDGE

CLEAR SIGHT LINE FOR PATH, MAINTAIN UNDERSTOREY VEGETATION

NORTH

VIRGIN

LEGEND – EARLY IDEAS

PARK BOUNDARY



PARK ENTRY





PROPOSED TREE

EXISTING TRAIL



PROPOSED PRIMARY TRAIL

EXISTING GREENWAYS LOOP

EXISTING DRAINAGE SWALE (SEASONAL WATER)

MARYLAND PARK CONCEPT PLAN

Please take a moment to review the ideas here and provide your feedback!

The Early Ideas Map and List have been generated from technical analysis of opportunities and constraints and discussions with City staff. These are preliminary starting points for developing the concept and require your feedback.

Do you have other ideas for the park, or thoughts about where park amenities or improvements are best suited? Please leave a sticky, complete a feedback form, or discuss with a project team member!

SHADE TREE PLANTING FOR **PICNIC AREA, PLAY AREA,** AND PRIMARY PARK ENTRY

> PARK ENTRY SIGNAGE & **AMENITIES**

14

4



8

20

ments on the

 $\left(3\right)$

MARYLAND RD.



EARLY IDEAS LIST

PHASE 1

EXPLORATION

CONCEPT

[see next board for descriptions and more information]

FEATURE AMENITIES

- **Develop Primary Trails**
- Develop a Play Area 2
- Add a Park Picnic Area 3
- **Provide Flexible Open Space** (4)

SUPPORTING AMENITIES

- Integrate Benches and 5 Seating
- Improve Park Entry Signage 6
- Add Interpretive Signage (7)
- P (8) **Designate Accessible Parking**
 - **Provide Bicycle Parking** (9)
 - **10** Add Waste Receptacles
 - Add a Footbridge (over the drainage swale)

NATURAL AREAS

- **Restore and Enhance Natural Areas**
- **13** Manage the Tree Canopy
- **Protect Natural Areas**



MARYLAND PARK CONCEPT PLAN

EARLY IDEAS LIST DESCRIPTIONS

These early ideas will be refined based on your feedback and further analysis. The list and numbering below corresponds with the EARLY IDEAS MAP on the previous board.

FEATURE AMENITIES

DEVELOP PRIMARY TRAILS

- ■ ► Formalize a primary park trail that is compacted gravel and accessible
 - Provide trails to connect the proposed amenities in the park (e.g. play area, picnic area, flexible open spaces)
 - Connect the park trail with the Greenways Loop and route to the Willow Creek Conservation Area

DEVELOP A PLAY AREA

- Incorporate a variety of play amentities to provide opportunities for children of all ages and abilities
- Consider different features such as slide, climber, spinner, group swing, and/or other play equipment
- Provide accessible connections to the play area, between play equipment, and onto play equipment
- Consider pour-in-place rubber surfacing to provide the best access


ADD A PARK PICNIC AREA

3

Add accessible picnic tables close to the play area and provide easy trail access from Maryland Road

PROVIDE FLEXIBLE OPEN SPACE

- Retain open spaces in the park to support flexible uses (e.g. frisbee, kite flying, soccer)
- Flexible open space can support small neighbourhood gatherings or small events (e.g. a birthday party)
- Provide several different areas within the park for flexible use by multiple visitors at the same time

















ACCESS & CIRCULATION

INTEGRATE BENCHES AND SEATING 5

- Provide benches near Maryland Road and Willow Creek Road park entry points and the flexible open space
- Provide benches as well as informal seating around the play area

IMPROVE PARK ENTRY SIGNAGE

▶ Include a primary park sign at Maryland Road, and a secondary entry sign at all other access points















6

8

9



DESIGNATE ACCESSIBLE PARKING

Provide an interpretive sign about Palmer

Dedicate two accessible parking spots on Maryland Road adjacent to the park entry and play area (allocate one spot in each travel direction)

Meadows near the main park entry and play area

PROVIDE BICYCLE PARKING


Provide bicycle racks for secure bike parking at the Maryland Road entrance in close proximity to the play area

ADD WASTE RECEPTACLES

- Provide animal-resistant receptacles at park entries on Maryland Road and Willow Creek Road
- Provide maintenance access and integrate separation of waste and recycling

ADD A FOOTBRIDGE OVER THE 11 DRAINAGE SWALE

- Provide a footbridge to access the north side of the park (along the primary trail)
- Provide a footbridge to connect the play area with the east side of the park





NATURAL AREAS

4





Carry out invasive species management in the park with a focus on the area surrounding the registered bald eagle nest tree

PHASE 1

EXPLORATION

CONCEPT

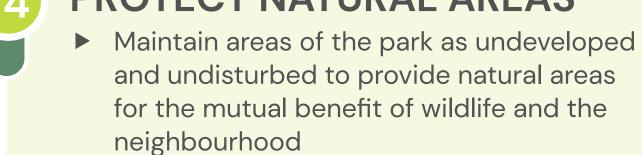
- Provide habitat enhancement planting in the areas where invasive species are removed
- Collaborate with neighbours or local community groups to provide ongoing stewardship and management of invasive plant species in the park



MANAGE THE TREE CANOPY

- Provide a clear sightline from the trail at the northwest part of the park through to the core park area off of Maryland Road
- Integrate shade tree planting with the park play area and picnic area

PROTECT NATURAL AREAS





Do you have other ideas?

Please fill out an input questionnaire! Open now through December 8.

<u>campbellriver.ca/Maryland-Park</u>



